



Romney Presbyterian Church 100 West Rosemary Map

Built in 1860, it was used as a hospital and a stable during the Civil War. Originally it had a bell tower and steeple, but those were removed because of the weakened condition of the building. 39.343577, -78.757235



Old Methodist District Parsonage 351 N. High St Map S Built 1868-1882, this 2-

story brick home is Victorian style with an Italian influence. 39.345514, -78.755073

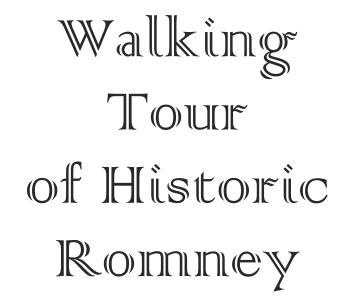


Hampshire House 1884 165 Grafton St. Map P A Victorian home built in 1884. In the early

A victorian nome built in 1884. In the early 1900's it served as weekday boarding for students from outlying areas who wished to attend Potomac Academy. 39.343246, -78.754719

## ACKNOWLEDGEMENT

Appreciation is expressed to the late Janet Harlow for the pen and ink artwork in this brochure.







91 S. High Street Romney, WV 26757 304-822-7477

www.cometohampshire.com E-mail: wvhccvb@atlanticbbn.net

The Town of Romney Romney was the first town to be incorporated December 23, 1762.



The Bottling Works 426 E. Main St Map A The old bottling plant operated from 1939 to 1978.

Now it serves as a reminder of times past, & a location of concerts, meetings & community events. 39.339039, -78.751338



### Liberty Hall or "Stonewall" Jackson's Headquarters 276 E. Main St. **Map F** Traditionally referred to as

"Stonewall" Jackson's headquarters, the house & grounds were used by

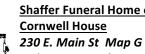
both Union & Confederate troops at various times during the war. It was built in 1858 by John B. White, clerk of the circuit & superior court in Hampshire County, who fled to Richmond to escape arrest from Union forces & served in the Treasury Department of the Confederate Government. 39.341097, -78.753992



Main St Map C Built in 1885 for \$1800, this small brick church features gothic stain glass windows & tiny porticos. The Tiffany-style altar window is in memory of the minister who served from 1886 to 1915. The marble baptismal front predates the church.

Saint Stephen's Episcopal Church 310 E.

39.340923, -78.753002



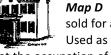
# Shaffer Funeral Home or

Built in 1914 in the Greek revival style, this majestic structure was the home of John J. Cornwell, the 15th governor of West Virginia. Governor Cornwell is credited with establishing the West Virginia State Police. 39.340859, -78.753701



WV Schools for the Deaf & Blind Administrative Bldg. 301 E. Main St. Map B

Built in 1846 as the Romney Classical Institute. The Romney Literary Society offered the buildings to establish the new state school. It became the state's school for the Deaf & Blind. The first session opened in September 1870 with 30 students. 39.3399814, -78.751784



#### The Boxwood 287 E. Main St. *Map D* Built in 1800 & reportedly sold for about \$10 for unpaid taxes. Used as a civil war hospital it is said

that the occupation of Romney from Union to Confederate official changing of hands56 times. 39.341681. -78.752924

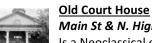


## Blue House/Lupton Home 261 E. Main St. Map E Built in 1900, this has been home

to descendants of LT. John Blue, famed Confederate spy, whose memoirs were published in "Hanging Rock Rebel". 39.341809, -78.753309

#### Kerns House 152 E. Main St **Map H** It was built by former prisoners of war, Hessian soldiers, after the Revolutionary War. The

front brick is of Flemish bound & the sides are American bound construction. The window glass is original. The American Legion bought it in 1945. 39.341345, -78.754749



## Main St & N. High St Map I

Is a Neoclassical edifice in the center of Romney, County Seat of Hampshire

County, WV. The present building was constructed in 1922 to replace the 1833 Courthouse destroyed by fire in 1921. The original bell still hangs in the domed bell tower. 39.342148, -78.756081



Literary Hall 1 W. Main St. Map L Home of the Romney Literary Society was built in 1870 as a meeting place for the Literary Society. Work begun on a new building named Literary Hall & an

effort was made to restore the original library. Ralph W. Haines, local historian, acquired & restored Literary Hall. It is listed on the National Register of Historic Places.

39.342236, -78.756606



Davis House 197 W. Main St. *Map M* Built prior to 1798, it was home to the Davis family, two sons to fought for the

Confederacy & one for the Union. Now a museum, it features Civil War artifacts & period furnishings. Tours are arranged at the Public Library. 304.822.3185 39.342742, 78.758472

## Next 3 sites located at Rt 50 W & School St. MAP N 39.342554, -78.765170

## **INDIAN MOUND CEMETERY**

Is 7 feet high & about 15 feet in diameter. It is one of the largest remaining mounds in the Eastern Panhandle of West Virginia. This mound has never

been excavated but similar mounds dug by Smithsonian Institution suggest the Hopewellian People constructed this mound between A. D. 500 and 1000.



Edwin Jacobs of St. Louis, Missouri had the Bell Tower built in memory of James Gregg Parsons & his wife, Catherine Forman Casey. W.W.

PARSONS MEMORIAL BELL TOWER

Keister built the Tower in September 1925.



## **CONFEDERATE MEMORIAL MONUMENT**

Not far within the cemetery stands the Monument, one of the first, if not the first of memorials erected in the south to the men who gave their lives for the

Confederacy. The Memorial Association which sponsored its erection, dedicated the monument on September 26, 1867.



House 51 W Gravel Lane Map K Wilson-Wodrow-Mytinger House is the oldest

in WV. Built between 1740-1780, it consists of 3 buildings--a kitchen, a dwelling, & an office. The paneled office walls & woodwork are reminiscent of a style prevalent in historic Williamsburg, VA. 39.341347, -78.757469



## **Taggart Hall House** 91 S. High St. Map J Clapboard "half" house built

a Quaker, on Lot #58 of the 100s of lots Lord Fairfax had surveyed to encourage settlement in the "western" counties. Built between 1795 & 1798 It has been a private residence until late 1990s. It was purchased by Fort Mill Ridge Foundation & currently houses a Civil War Museum. 39.341290, -78.757231



## **First United Methodist Church**

Built in 1869, the building was destroyed by fire in 1903. The

present building was erected in 1904. 39.342482, -78.756404



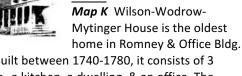
#### Mt. Pisgah Church 239 N. High St. Map R


Serving the black community since 1886, the addition on the north side of the original church was completed in 1998.

39.344360. -78.755473



## Wilson-Wodrow-Mytinger





by Francis Taggart (or Tygart),



49 N. High St. Map O